Attending Perspectives in Assistive Technology

Driving Directions, Finding Parking, and Locating the Classroom

(I'm providing the simplest directions, which are not necessarily the fastest or the shortest.)

Taking 101:

- isquito Greek Wisteria D ate St 2 101 woodland Ave Oak Ct Cooley Ave Oakes St Universit Baines St Verbena O, escent or Jasmine Way Pulgas Ave Camellia Of Center Dr AD Abelia Way Edgewood Dr A Lincoln Ave Wisteria Dr. Daghneway Woodland Ave Hamilton Ave Edgewood Dr PH IIPH Jefferson Dr y Dana Ave Patricia Ln Forest Ave Jackson Dr Pitman Ave Martin Ave S Greer Rd Rhodes Alester Ave /vy Ln n9 Ave ning Ave Chae Walter Hays Dr Iris Way Greenwood Ave Harriet St Heather Ln Harker Ave H-Calloria by Santa Ana St Walnut Dr Parkinson Ave Embarcadero Rd Contration of Hopkins Ave Louis Rd 415more Per Rd 8 Palo Alto Junior 俞 Barbara Dr Museum and Zoo Byron, S. TRIPLE EL Ve,
- 1. Take 101 toward Palo Alto, get off at Embarcadero Rd westbound

- Emerson St 73 St High St Emerson St Arboretum Palm Dr Grove Embarcadero Alma St Stel St Palo Alto High School S Lasuen St El Camino Grove Stanford Stadium 🐱 Churchin Pare 82 Palo Alto Unified School District Toyon Grove ts Center at University
- 2. Cross Alma and El Camino Real, Embarcadero Rd turns into Galvez St

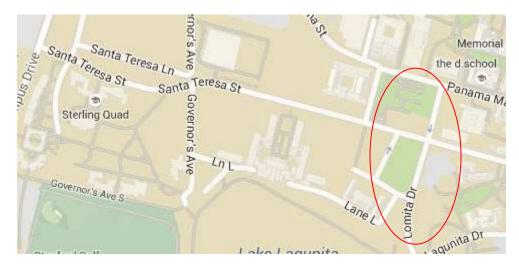
3. Make a right turn onto Campus Dr



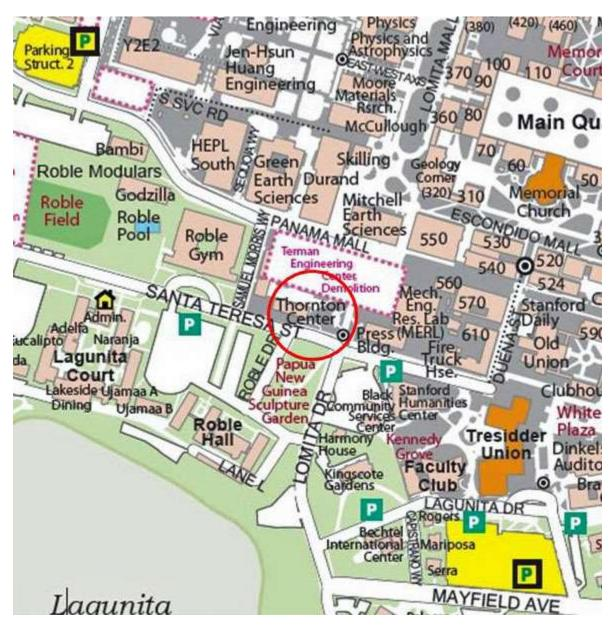
4. Follow Campus Dr loop to Santa Teresa St



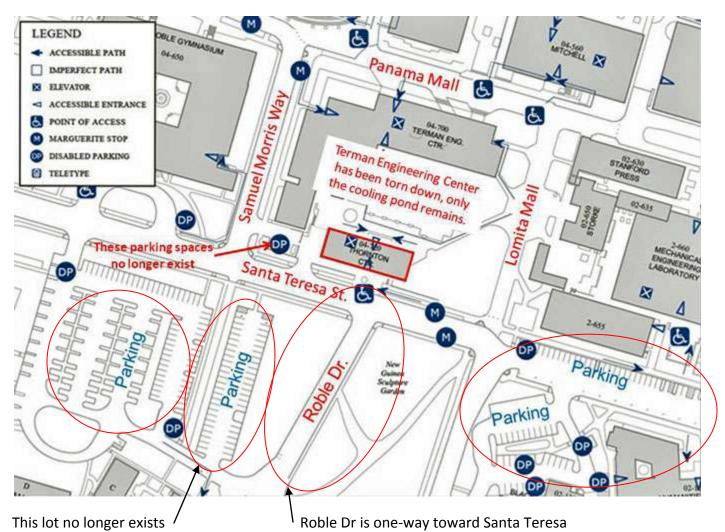
5. Make a left turn at Santa Teresa (it is a roundabout) and proceed towards Lomita Dr.



6. Your destination is the Thornton Center



7. This map shows parking options: a parking lot, along Roble Dr and further down along Santa Teresa St



Parking in "A" or "C" spaces after 4pm is free and does not require a parking sticker.

8. Cross Santa Teresa and make your way to the Thornton Center. There is a breezeway in the middle of the building flanked by two staircases. Walk between the staircases. The classroom is on the left, past the elevator – Room 110.



9. The classroom is through the double doors, Ladies room is on the left.



Taking 280:

1. Take 280 toward Palo Alto, get off at Sand Hill Rd eastbound

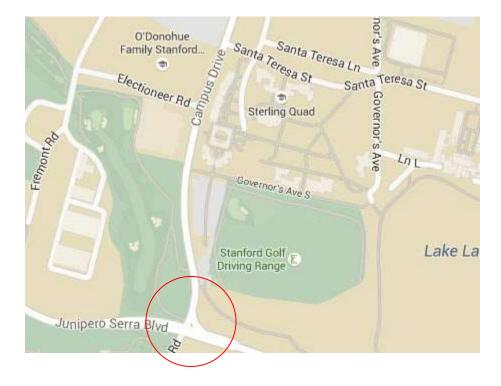


2. Proceed on San Hill Rd until you reach Santa Cruz Ave, make a right turn



- 3. Immediately get into the left lane and make a left turn onto Junipero Serra Blvd.

4. Make a left turn on Campus Drive West





5. Proceed to Santa Teresa St and make a right turn (it is a roundabout)

6. Proceed towards Lomita Dr and follow directions from #6 above (Taking 101) on Page 6

Stanford Vicinity map at: https://www.google.com/maps/@37.4265567,-122.1764775,14z